Chimera, Segmentation, Rigid Fitting of Structures into Maps

Greg Pintilie, NCMI, BCM, Houston

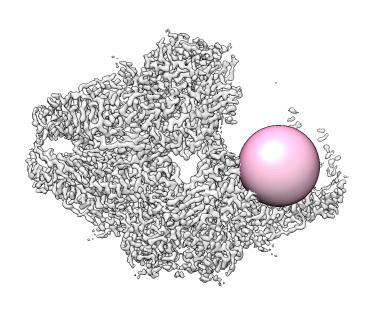


Overview

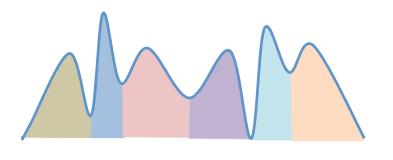
- Segmentation
- Fitting structures into maps
- Validation of fitting results
- Demo/Tutorial

Segmentation of Density Maps

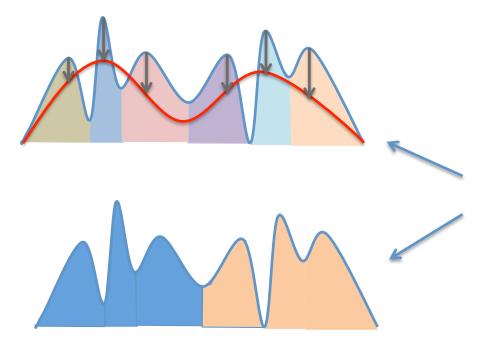
- Tools
 - Chimera
 - Volume Eraser
 - Zone Tool
 - Amira
 - Segger (Chimera)



Segger – 1D Example

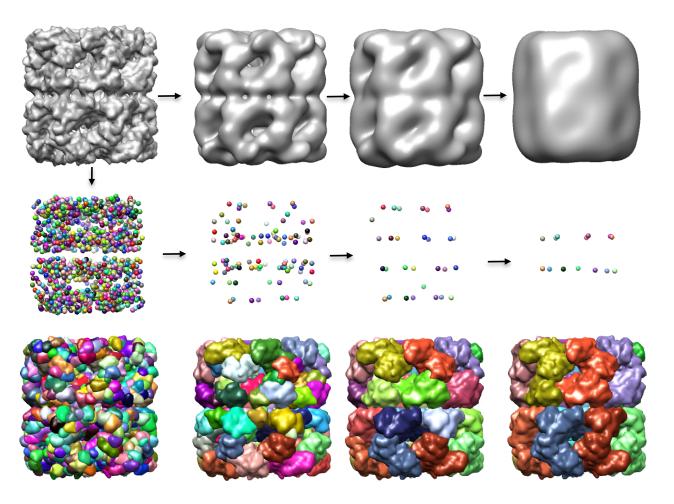


Topological/Watershed Segmentation (Non-parameteric clustering)



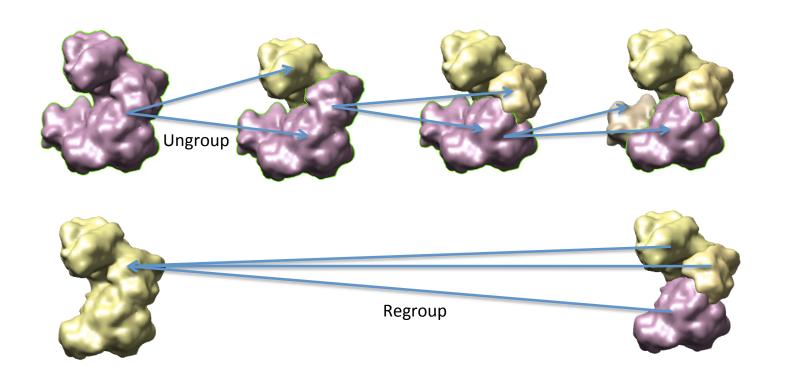
'Smoothing and grouping' Scale space analysis

Segger Segmentation – 3D



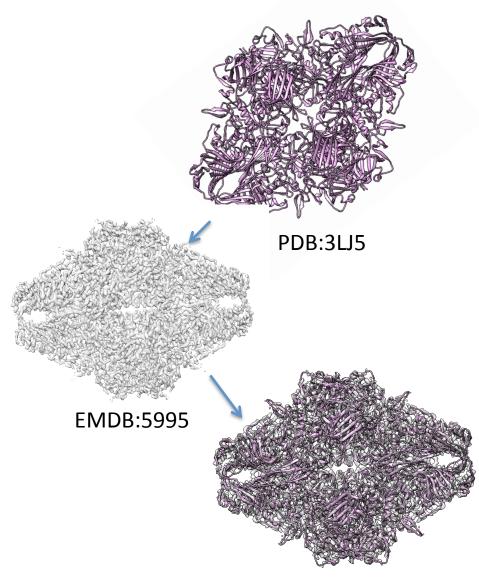
"Smoothing and grouping"

Segger - Interactive Regrouping

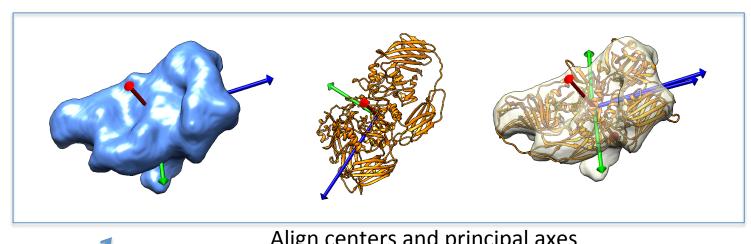


Rigidly Fitting Structures Into Maps

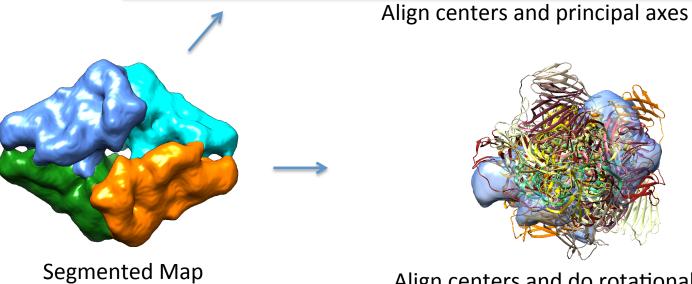
- Tools
 - Chimera
 - Fit in Map
 - Situs
 - ADP-EM
 - EMfit
 - Segger (Chimera)
 - Fit to Segments



Segger – Fit to Segments

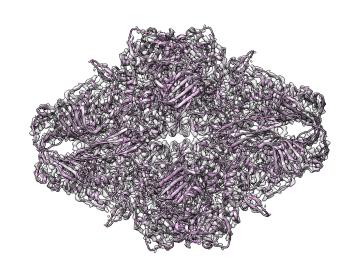


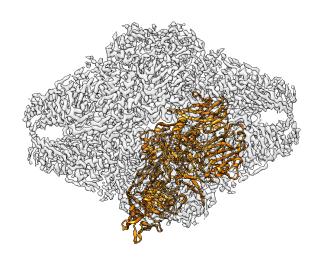
Align centers and do rotational search

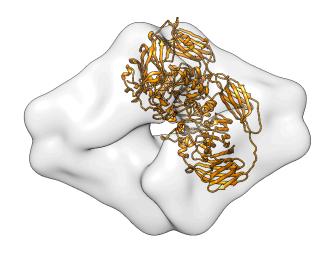


Validation of Rigidly Fitted Models

- How do we know a model is fitted correctly into the density map?
 - Do features align?
 - What are cross-correlation and other scores?







Validation of Rigidly Fitted Models

Z-score

- Sort scores from highest to lowest
- Is top score the correct fit?
 - How many standard deviations above the mean is the top score

$$Z = \frac{S_1 - Avg(S_{2..N})}{StDev(S_{2..N})}$$

